

Undevelopment at Quaker Marsh & Bartolomei Conservation Area



 Allow plenty of time for all details to be taken care of

 Acknowledge any conflicts with other local priorities (ex. affordable housing, historic preservation)

Budget for "all angles" of the project

 Leverage funds (local, state, federal) and other resources

#### Quaker Marsh property - .74 acres





- Conservation values include:
  - Estuarine habitat, coastal bank, freshwater wetland fringe and salt marsh
  - Scenic vistas of Wild Harbor River estuary and salt marsh
  - Linkage to Town-owned open space (and potential future open space acquisitions nearby)
- Additional public benefits:
  - Public access to Wild Harbor River
  - Visual impact along roadway











# **Restoration Goals**





Create vegetated buffer along neighboring parcel boundary & wetland river bank Enhance habitat - remove invasive species - re-vegetate with herbaceous plants and low growing shrubs - install osprey pole Enhance public access & appreciation - Kayak launch - Benches

























## Quaker Marsh Undevelopment

#### Total Cost: \$367,856

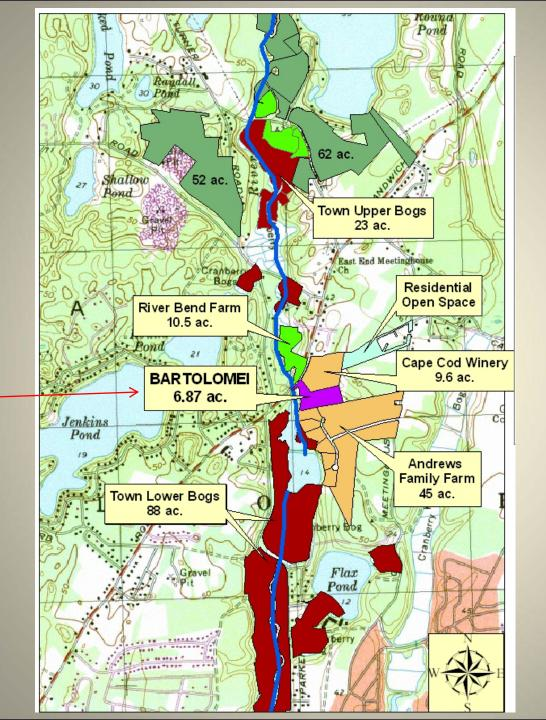
Acquisition -\$355,000
 Demolition - \$12,856 (includes re-grading)


#### Partners:

 Coalition for Buzzards Bay – NAWCA grant for acquisition assistance
 New England Wildflower Society – provided seeds from local sources
 T3C volunteers!! And land stewards

#### Bartolomei Conservation Area – 6.87 acres







### **Bartolomei Conservation Area**

- Conservation values include:
  - Linkage to protected open space in the Coonamessett River corridor
  - Estimated rare species habitat
  - Water frontage, wetlands, herring run, and natural vegetation
- Additional public benefits:
  - Scenic views
  - Public access for canoeing and kayaking
  - ADA compliant handicapped accessibility

## **Bartolomei Conservation Area**









# **Bartolomei Conservation Area**











## **Restoration Goals**

Erosion control


-Re-grade,
re-vegetate & restore
natural ground
surface contours

 Enhance public access & appreciation

- -Benches
- -Handicapped accessible trails
- Shade tree plantings



#### ADA Compliant Trail System





#### Bartolomei Undevelopment

Total Costs: \$1,050,097

- Acquisition -\$1,000,000
- Demolition \$18,245
- Grading and seeding \$4,020
- Fuel tank removal \$300
- 21 E assessment & remediation \$7,532
- Handicapped trail \$22,000

Partners:

- Town of Falmouth CPC \$320,373
- LAND Grant \$500,000
- Cape Cod Commission \$16,082
- Commission on Disabilities \$4,000
- T3C volunteers, Eagle Scout, and land stewards



Allow plenty of time for all details to be taken care of:

- Possible asbestos removal or other environmental remediation
- Utilities (Dig Safe, water, electricity, septic, oil tanks)
- Demolition permitting (Building Dept., Con Com, DNR)
- Take care to work through conflicting issues
- Budget for "all angles" of the project:
  - Demolition costs (buildings, pavement, fencing, debris)
  - Environmental testing & remediation costs (21E assessment, asbestos)
  - Restoration costs (re-vegetation, trails)

Leverage funds (local, state, federal) and other resources